SAGRO200 Version 09-04-2025

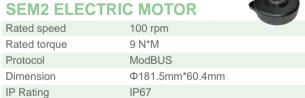


#### **S200 GNSS RECEIVER**



**%** +86-21-60835489

+86-21-60835497



#### T10 PLUS GNSS TABLET

1101 200 014	30 IADELI
Screen	10.1" touch screen, 1280×800 pixels
CPU	Quad-Core 2GHZ
Communication	4G/Bluetooth/WiFi/CAN/USB/ Serial port
Memory	2GB RAM+16GB ROM, upgradable
GNSS	GPS/BDS/GAL/GLO/QZSS

#### **EXT**

EXTERNAL C	AMERA	1 4
Resolution	720×576 pixels	-
CMOS	1/3" CMOS	
Mode of lighting	Infrared	
IP Rating	IP67	

## Singular XYZ

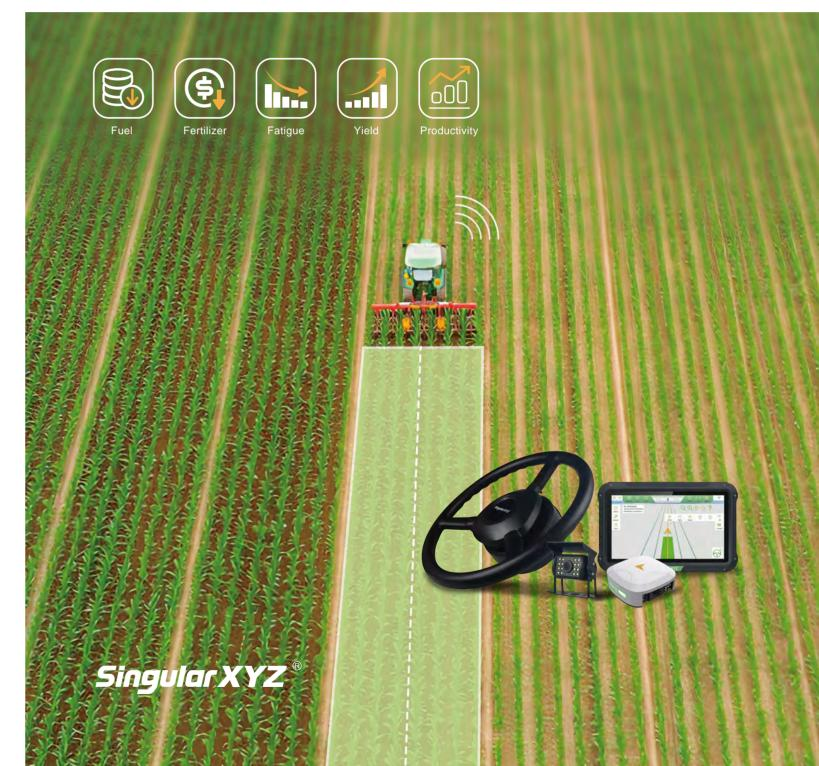
SingularXYZ Intelligent Technology Ltd.

🔘 Floor 2, Building A, No. 599 Gaojing Road, 201702 Shanghai, China www.singularxyz.com

## **SAGR0200**

**AUTOMATED STEERING SYSTEM** FOR PRECISION AGRICULTURE

## **Smart Antenna Design, Simply Your Farming**



Upgraded with a smart-antenna design, the SAgro200 auto-steering system boasts enhanced integration, reducing components for easy installation, greater stability, and seamless transferability between tractors. Experience hands-free farming precision with ±2.5cm auto-steering, streamlining tasks for farmers and elevating farming quality and efficiency.

## HIGHLY INTEGRATED 3 MAIN COMPONENTS ONLY

In order to reduce the installation difficulty and improve the system stability and compatibility, the SAgro200 system is highly integrated with only 3 main components – console tablet, motor steering wheel and GNSS smart antenna.







**95%**Compatibility



**ISOBUS**\*
Compatibility

\*The SAgro200 offers an optional ISOBUS-compatible version, enabling seamless integration with ISOBUS-supported implements for standardized data exchange, improved compatibility, and more efficient farming operations.

### YOUR ADVANTAGES — LESS INPUT, HIGHER OUTPUT

20% T

Maximize the land utilization

24/7
OPERATION

No visibility restrictions, day/night mode

**30%** ↓

Less fuel and fertilizer waste

±2.5cm

High-precision full-constellation GNSS engine


90% LABOR & FATIGUE

Free your hands. No high driving skills demands

80% ↓
HUMAN ERRORS

Farms & plots management, real-time working status display

# **HIGH-COMPATIBILITY -**ANY TRACTORS, ANY IMPLEMENTS, ANY TASKS



### **RELATED AGRICULTURAL SOLUTIONS**

### **Smart Base Solution**

- Historical Base Record
- · One-Click Startup



## **SV100 Three-in-One Base Solution**

- · Reference Station
- · Portable Base
- RTK Bridge



### **Farm Features Surveying Solution**

Centimeter-level surveying of farm boundaries, AB guidance lines, ditches and other features.

Save costs and contribute to your smart farming capabilities like route planning and management.

